

College Park Airport Safety Project Report

Presenter: Christine Fanning Chief of Natural and Historical Resources Division M-NCPPC, Department of Parks and Recreation Prince George's County





Safety Project: Goals

- Safety for Public and Pilots
- Environmental Stewardship
 Minimize Impact & Restore Resources
- Enhanced Amenities
- Improved Community Engagement and Communications



Safety Project: Phases

 Phase One: Airport Layout Plan Development includes Obstruction Analysis (2012)

 Phase Two: Runway Renovation and Compliance with FAA / MAA Threshold Recommendations (2019)

 Phase Three: Obstruction Removal and Conservation / Community Commitment (2020)

 Phase Four: Precision Guidance System and Taxiway Renovation (2021)



Safety Project: Compliance

Met or exceeded all Federal, State, County and Local Regulations

- Federal Aviation Administration (Federal)
- Army Corp of Engineers (Federal)
- Maryland Department of the Environment (State)
- Department of Natural Resources (State)
- Maryland Aviation Administration (State)
- Prince George's County Soil Conservation District (County)
- Prince George's County Tree Conservation Plan (County)
- City of College Park tree canopy replacement requirements;



Airport Operations

- Airport operating license was renewed on October 1, 2020 through September 30, 2021 by the Maryland Aviation Administration
- Airplane traffic over the past three years:
 - 2018: 5 flights/day, 36 flights/week, 155 flights/month
 - 2019: 8 flights/day, 58 flights/week, 252 flights/month
 - 2020: 6 flights/day, 41 flights/week, 176 flights/month



Obstruction Mitigation





Obstruction Mitigation

- Work is complete with 387 trees removed and 1,173 trees trimmed, which is 60 percent less than the projected 3,000
- FAA dictates the exact mitigation area and obstruction height
- No intention to significantly expand airport operations
- Department of Natural Resources conducted final inspection and approved site – noting that all operations have been completed and all skid trails have been stabilized



Google Earth



live more, play more pgparks.com

>>RW 15

trees

8

2

0

-

trees **B**S irees 000 15 1 580 \$**7** 6 () (6 2 **m**

G 200 trees F 200 trees

e Trimming Impact Counts by



live more, play more pgparks.com

10 1 00

Google Earth

A 17 trees

B 44 trees

26 trees

3 87 trees

E 276 trees

Tree Impact Counts by Zone

Beyond F 256 trees


156 trees 25 trees

Legend

Obstruction Mitigation







Tree Re-Planting









Tree Re-Planting

 \bullet

- Spring 2020: Planted 122 trees near eastern side of the Airport runway 33
 - Fall 2020: Planted 589 trees in and around the City of College Park including 376 canopy trees and 213 flowering trees
 - Spring 2021: Donating 500 trees to local community
- Summer 2021: Continued stabilization, invasive species removal, cover crop planting, landscaping



Tree Re-Planting

Fall 2021:

- 1,054 trees will be planted in the City of College Park and watershed including 719 canopy and 335 understory

- 8,585 shrubs and 3,265 herbaceous plants will be planted in the areas near the east and west ends of the runways

A total of 1,765 trees will be planted by December, 2021.



Tree Re-Planting Plan

Survivability Strategy:

- Evaluation of tree loss due to trimming will take place after the 2022 growing season. Lost trees will be re-planted in Fall 2023.

- Evaluation of tree loss from the Fall 2020 replanting will take place in September 2021 (after cicadas). Lost trees will be re-planted in Fall 2022.

Zone 2 Species & Counts

- Viburnum lentago 10
- Viburnum dentatum 8
- Viburnum prunifolium 10
- Cornus sericea 5
- Amelanchier cannadensis 5
- Magnolia virginiana 5
- Aronia arbutifolia/melanocarpa 8
- · Lindera benzoin 8
- · Cercis canadensis 'Covey' 4
- · Chionanthus virginicus 4

Zone 1 Species & Counts

- Cercis cannadensis 5
- Cornus florida 10
- Quercus rubra/alba/palustris 10
- Acer rubrum ('October Glory' & 'Red Sunset') - 10
- Betula nigra 3
- Fagus grandifolia -2
- Nyssa sylvatica 5
- Tilia americana 2
- Platanus occidentalis 4
- Carya ovata 2
- Ulmus americana 'Valley Forge' varietal - 2

Phase One



Zone 2 Spring 2020

Zone 3

Zone 1 Spring 2020

Campus Drive

Phase Two



and the

S211 Campus Dr Zone 4 Fall 2020

1 1 1

Zone 5 Fall 2020

Campus Drive

Zone 4 Planned Types

- Flowering- 12
- Canopy 34

Zone 5 Planned Types

Flowering- 67
 Canopy - 55



Zone 6 Fall 2020

Rho

Pierce Avenue

4901 Lakeland Rd

Zone 6 Planned Types

Flowering- 25
 Canopy - 32

Phase Two

Phase Two

Parks & Recreation M-N C P P C live more, play more

一長夏

F

Zone 9 Fall 2020

Zone 7 Planned Types

- Flowering- 14
- Canopy 35

Zone 8 Planned Types

- Flowering- 30
- Canopy 66

Zone 9 Planned Types

• Flowering- 17

• Canopy - 80

Metzerott Road

MD-193

18-7-18- M

Zone 8 Fall 2020

4300 Metzerott Rd

Zone 7

Fall 2020

Phase Two

wood Park



Contain a finite an

Photocol American Failure Provident State Line marks a parameter in in a constant of a fine in

R. M. B. T. Party

110 - UI MILL

(154-301) Stands Represent

Har-Hiller oner mount !

Constant and the West

Sau Proprie Witten 1. The strength of the second ANTERIA STREET Salard number of the first The man we will a

A STRUCTURE WITH WITH AND A STRUCTURE AND A

NET OF THE STORE OF THE STORE

the appertunit that

1 tomaterrations

S INSTANCE INCOME

COLEMENTARY REAL PROPERTY.

Zone 10 Fall 2020

Zone 10 Planned Types

• Flowering- 48 · Canopy - 74

9699 53rd Ave

BH LAN C

11100



Zone 11 Planned Types

• Understory Tree- 73

• Shrub- 2066



Zone 11

Fall 2021



Zone 12 Fall 2021

Zone 12 Planned Types

• Understory- 9

+ Canopy-30



-

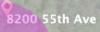
May

Zone 13 Fall 2021

Zone 13 Planned Types

िक्षिय

Understory - 6
Canopy - 90





live more, play more

Zone 14 Planned Types

• Understory -5 • Canopy -60

Zone 14 Fall 2021

Parks & Recreation live more, play more

100

Zone 15 Fall 2021

Zone 15 Planned Types

A TAX STATIST

I - - To w

Section Sec

700 mixed species 1" caliper trees will be planted in a new Forest Stand Delineation



Zone 16 Fall 2021



Old Calver

Zone 16 Planned Types

- Understory 67
- Shrub 6519
- + Herbaceous 3265



live more, play more pgparks.com

Zone 17 Fall 2021

10.77

Zone 17 Planned Types

Phase Three

· Canopy-14



Enhanced Amenities





Shade Structures



Two permanent shade structures.


















Parks & Recreation Ive more, play more pgparks.com















Disc Golf

- On-site meeting Sunday, April 18
- Replanting in this area can't take place until course is finalized





Community Engagement



Planting a Partnership

Department will give away 500 trees to local community on May 1 as part of a "trees for tomorrow" campaign and our overall tree renewal commitment.





C @pgparks

1909 Corporal Frank Scott Drive College Park 20740



call 301-699-2255;TTY 301-699-2544 for customers who are deaf, hard of hearing, or have a speech disability The Department of Parks and Recreation encourages and supports the participation of individuals with disabilities. Register at least a minimum of two weeks in advance of the program start date to request and apaparksandrec receive a disability accommodation





Planting a Partnership

- Trekking the Tarmac New tour of the Airport that includes the many "firsts" such as first military aviation training facility and the first airmail flight.
- Latinas in Aviation: October 2021
- Exploring: Ideas for Underused Space, Air Show





Questions

Email PublicAffairs@pgparks.com

Presentation www.mncppc.org/3030/College-Park-Airport